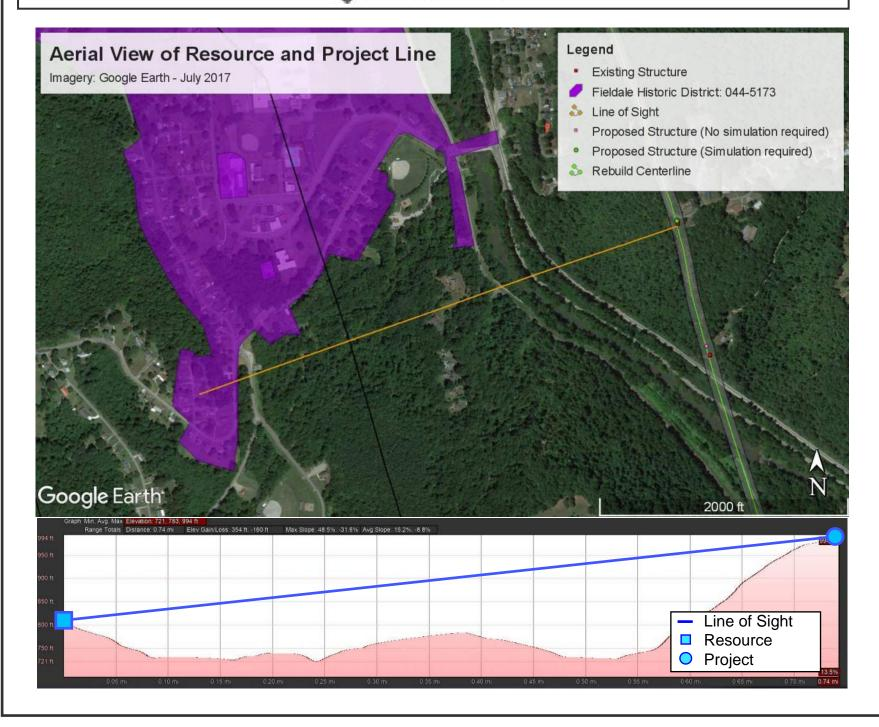
APPENDIX B VISUAL SIMULATION AND LINE OF SIGHT ANALYSIS

Fieldale Historic District: 044-5173


Visual Simulation and Line of Sight Analysis

Produced by POWER Engineers Inc. Cultural Resources Department







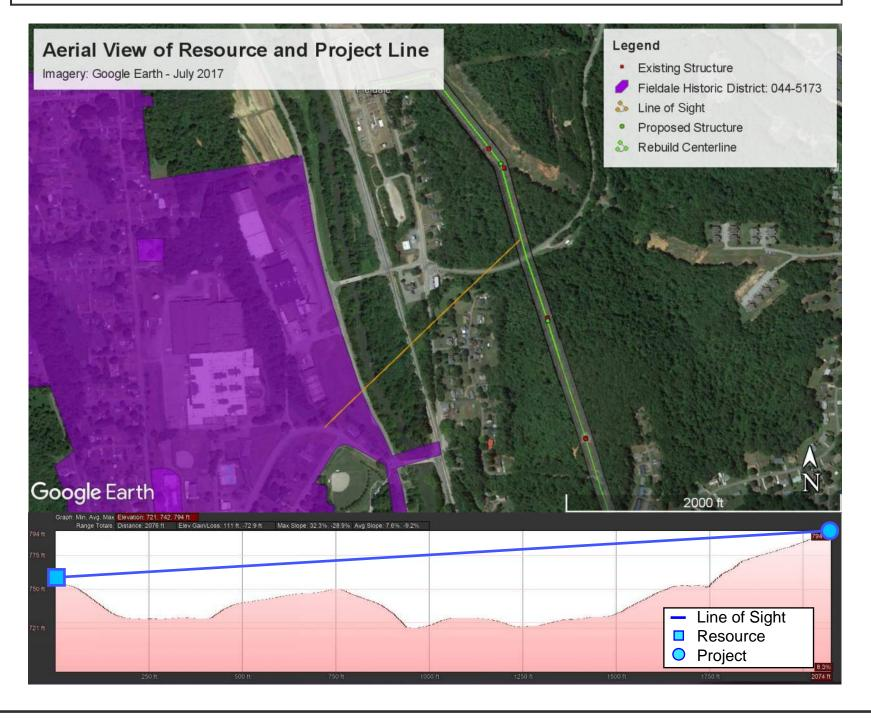


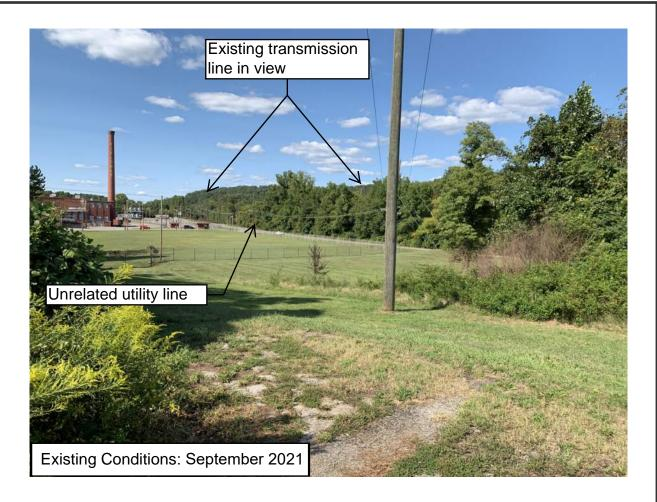
Fieldale Historic District: 044-5173


Visual Simulation and Line of Sight Analysis

Produced by POWER Engineers Inc. Cultural Resources Department







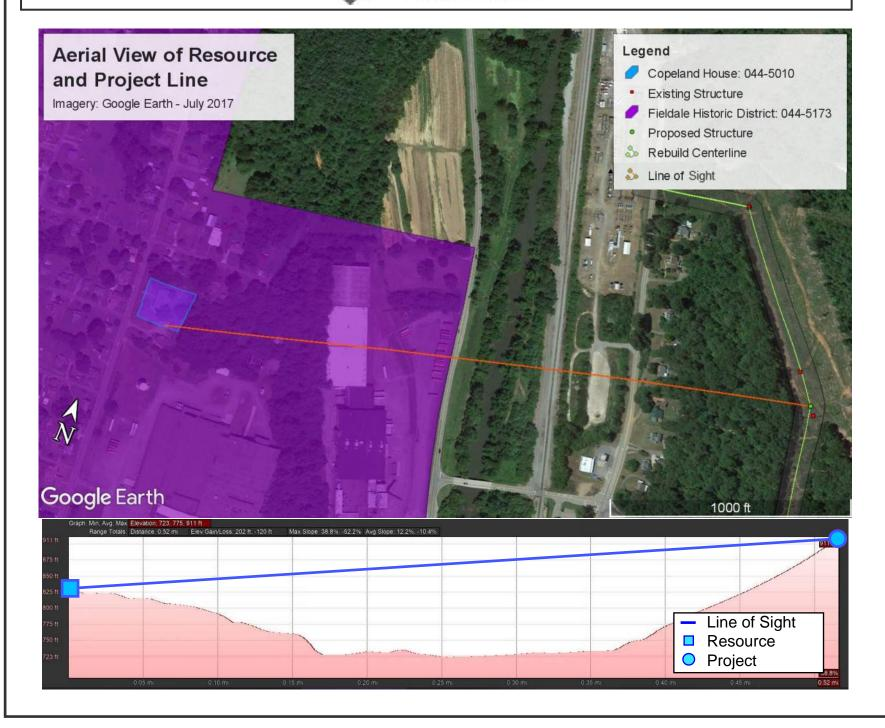


Fieldale Historic District: 044-5173 & Virginia Home: 044-5010

Visual Simulation and Line of Sight Analysis

Produced by POWER Engineers Inc. Cultural Resources Department





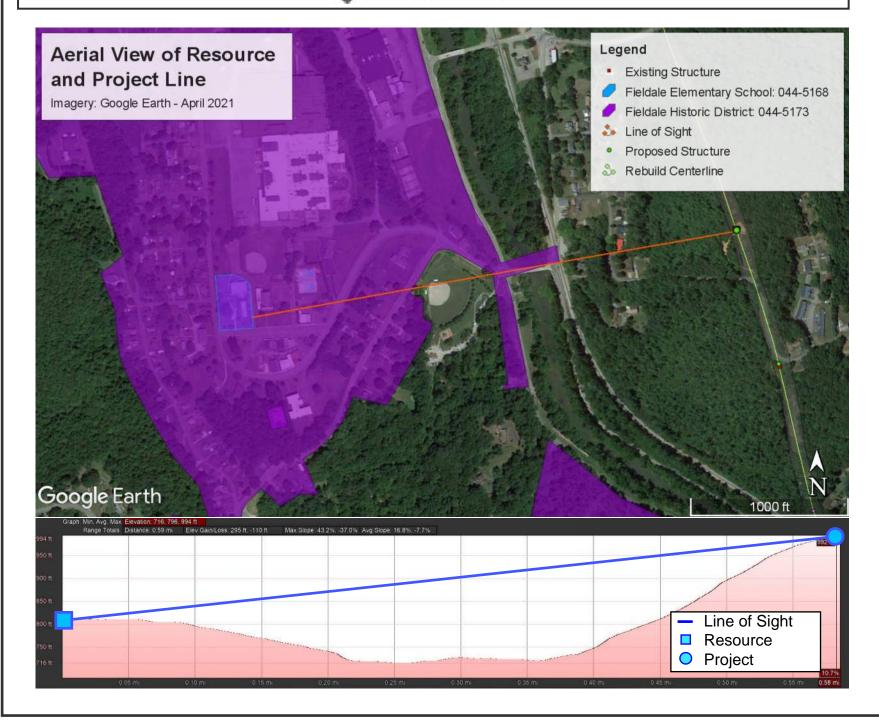






Fieldale Historic District: 044-5173 & Fieldale Elementary School: 044-5168 Visual Simulation and Line of Sight Analysis

Produced by POWER Engineers Inc. Cultural Resources Department







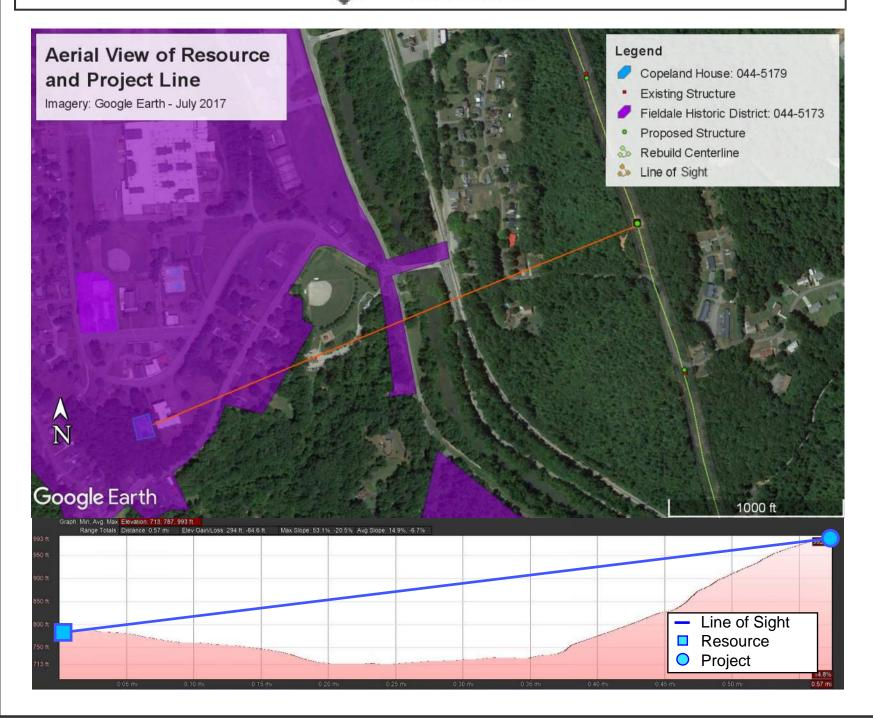


Fieldale Historic District: 044-5173 & Copeland House: 044-5179

Visual Simulation and Line of Sight Analysis

Produced by POWER Engineers Inc. Cultural Resources Department









Fieldcrest Lodge: 044-5166 Visual Simulation and Line of Sight Analysis Produced by POWER Engineers Inc. Cultural Resources Department



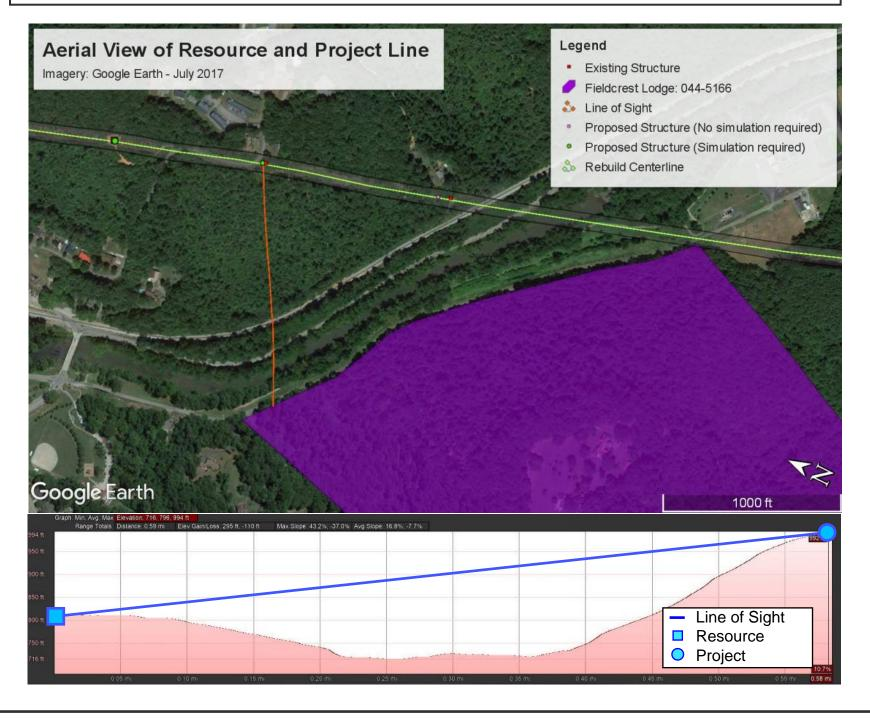
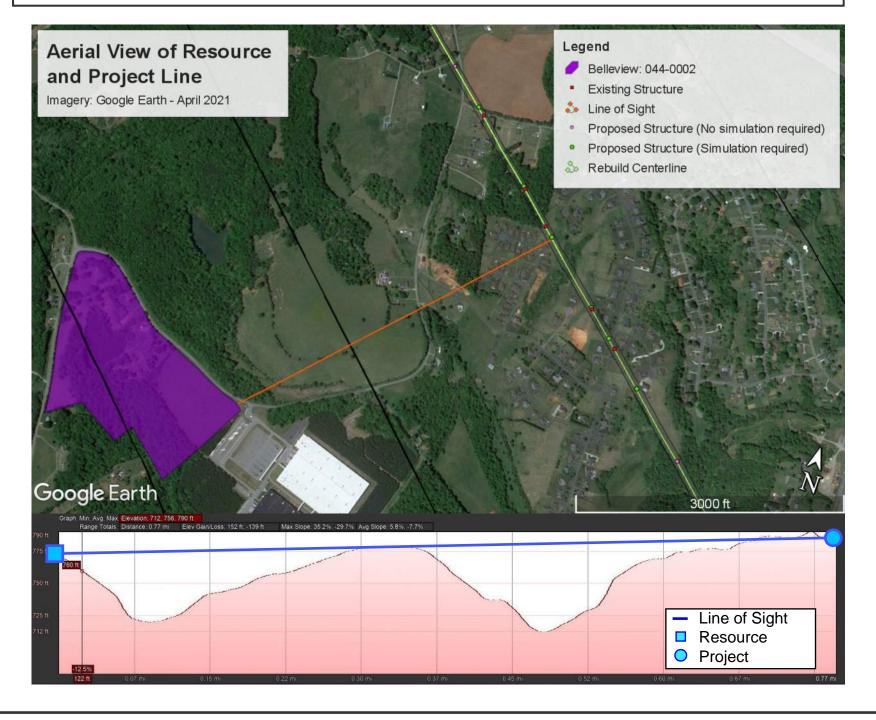




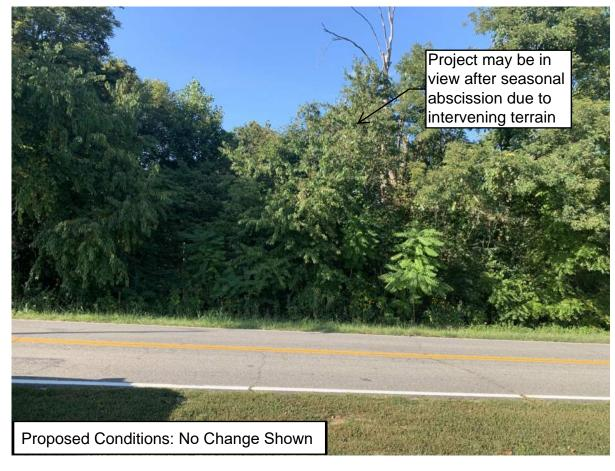


Figure 7 Belleview: 044-0002 Visual Simulation and Line of Sight Analysis Produced by POWER Engineers Inc. Cultural Resources Department



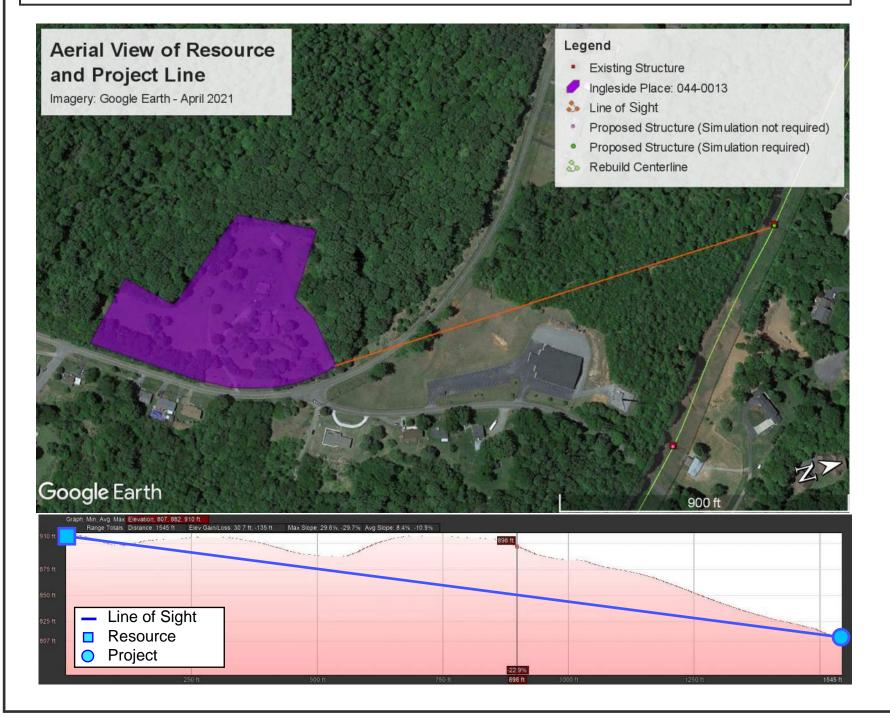







Ingleside Place: 044-0013 Visual Simulation and Line of Sight Analysis Produced by POWER Engineers Inc. Cultural Resources Department





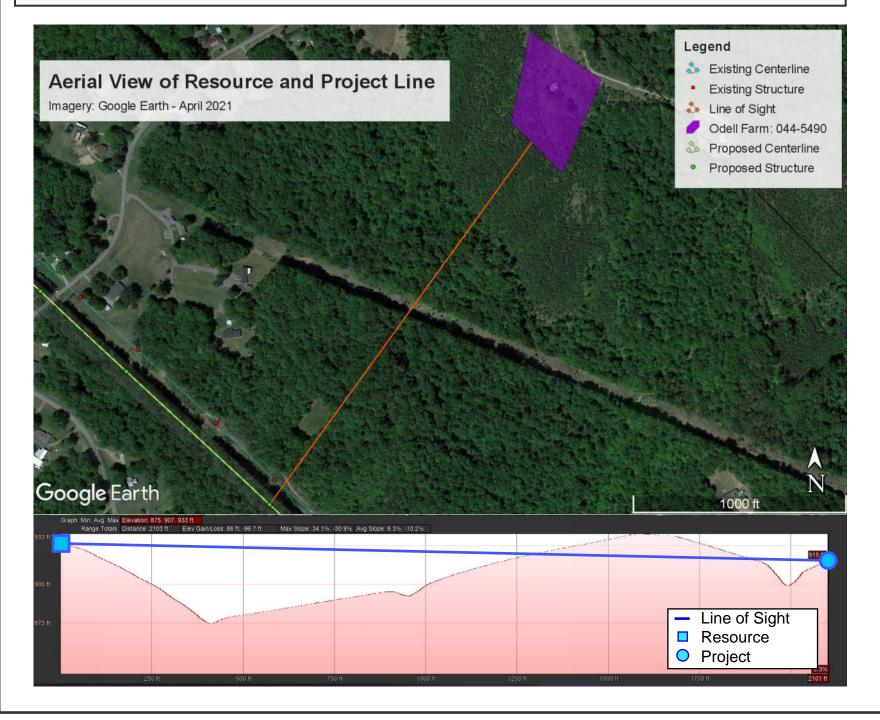


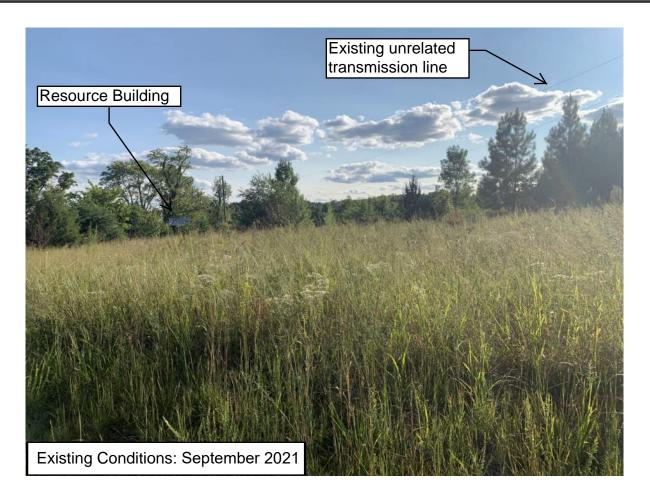


Odell Farm: 044-5490

Visual Simulation and Line of Sight Analysis Produced by POWER Engineers Inc. Cultural Resources Department

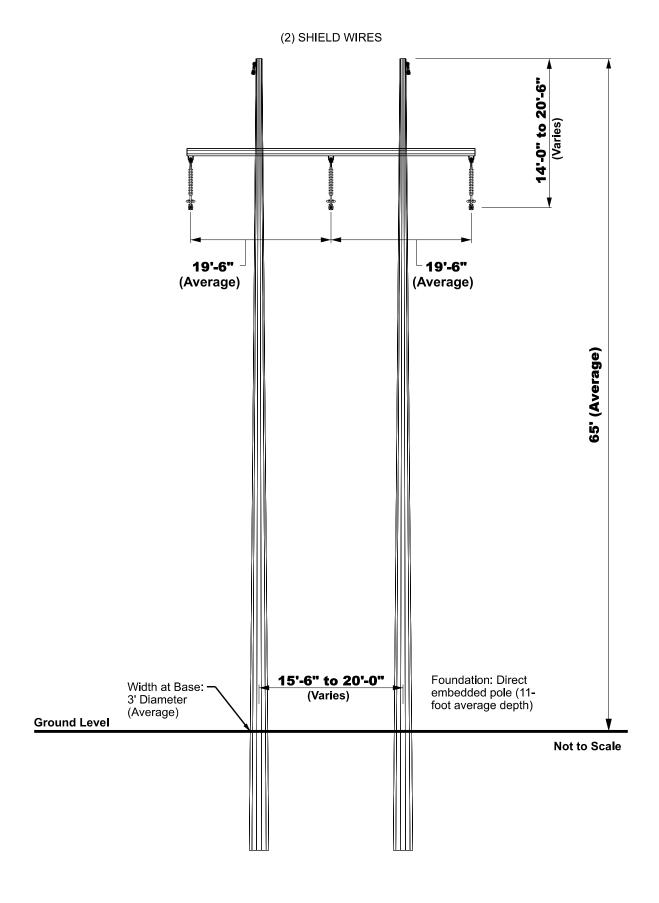





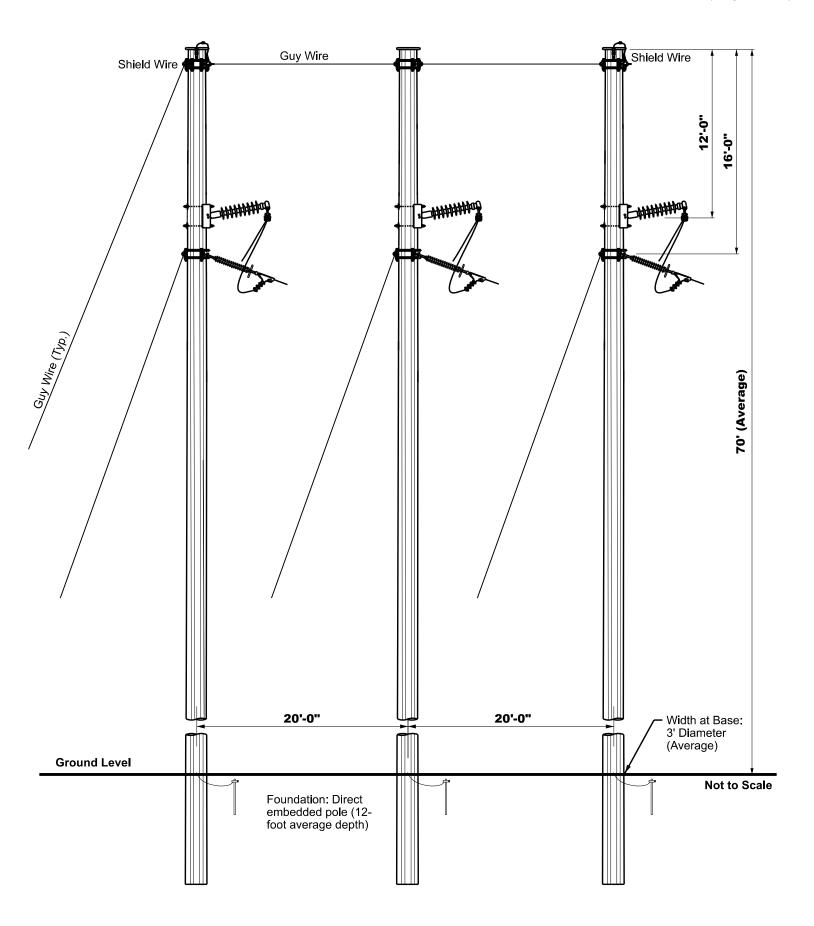


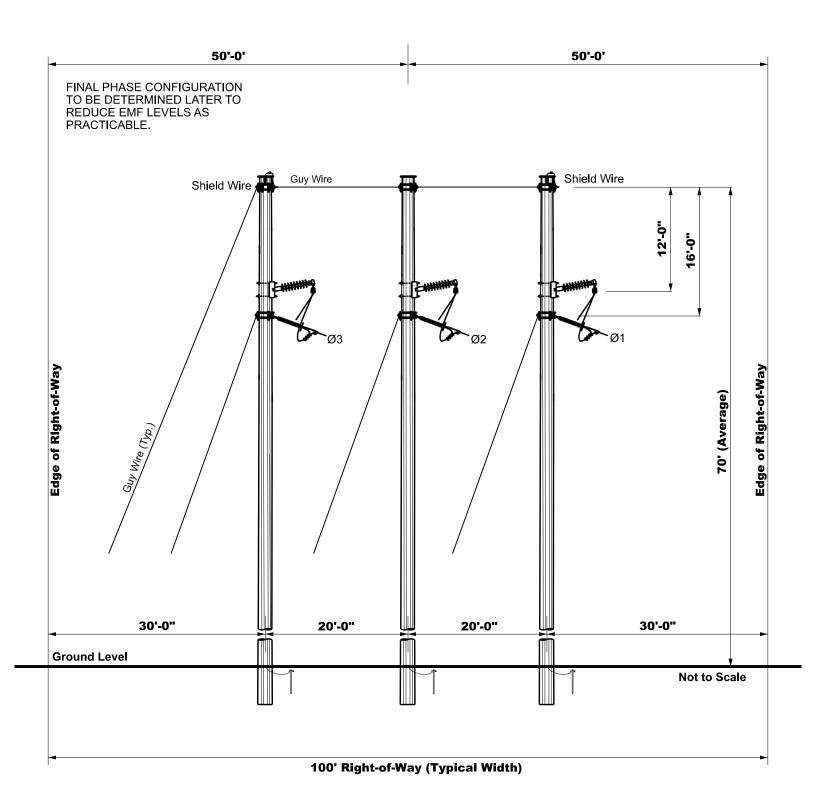


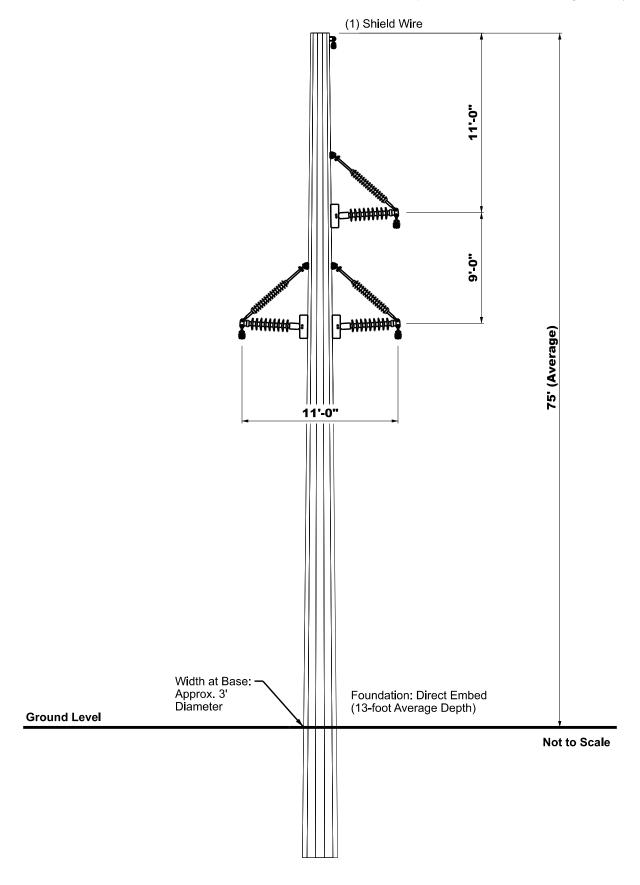
APPENDIX C PROPOSED TYPICAL STRUCTURES

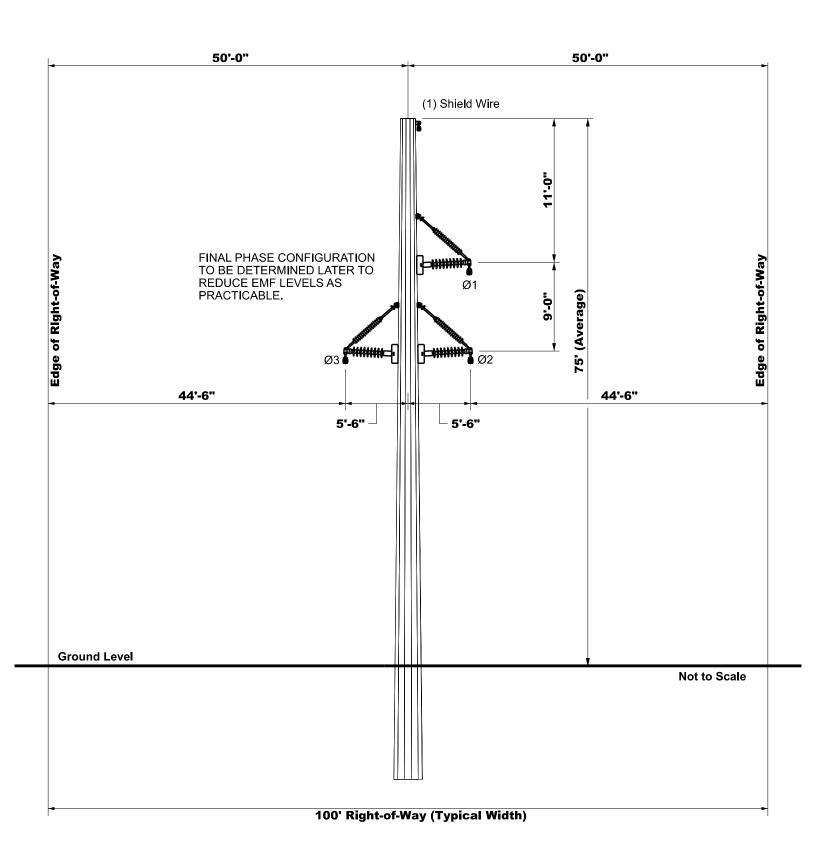


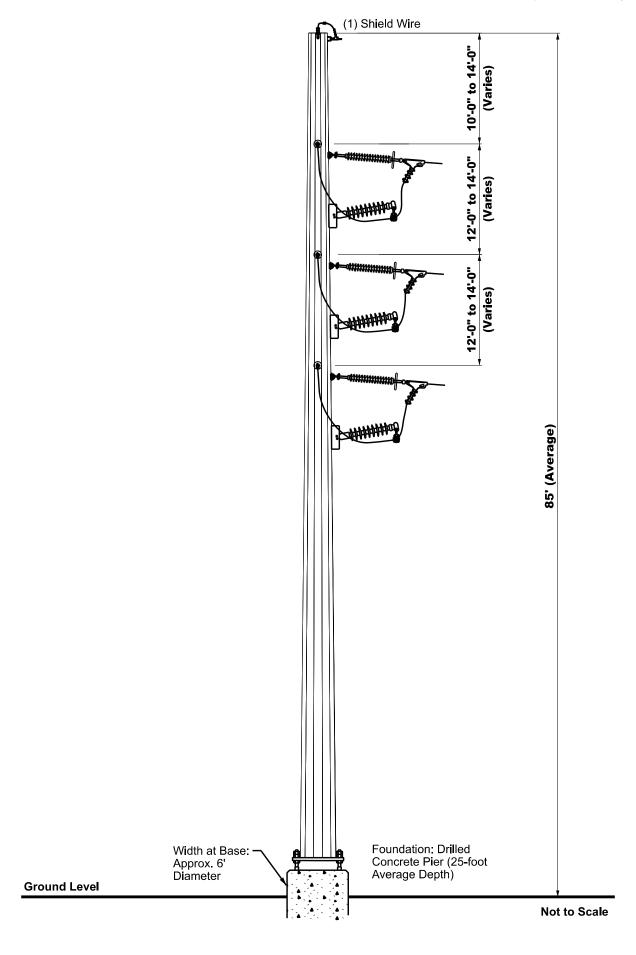


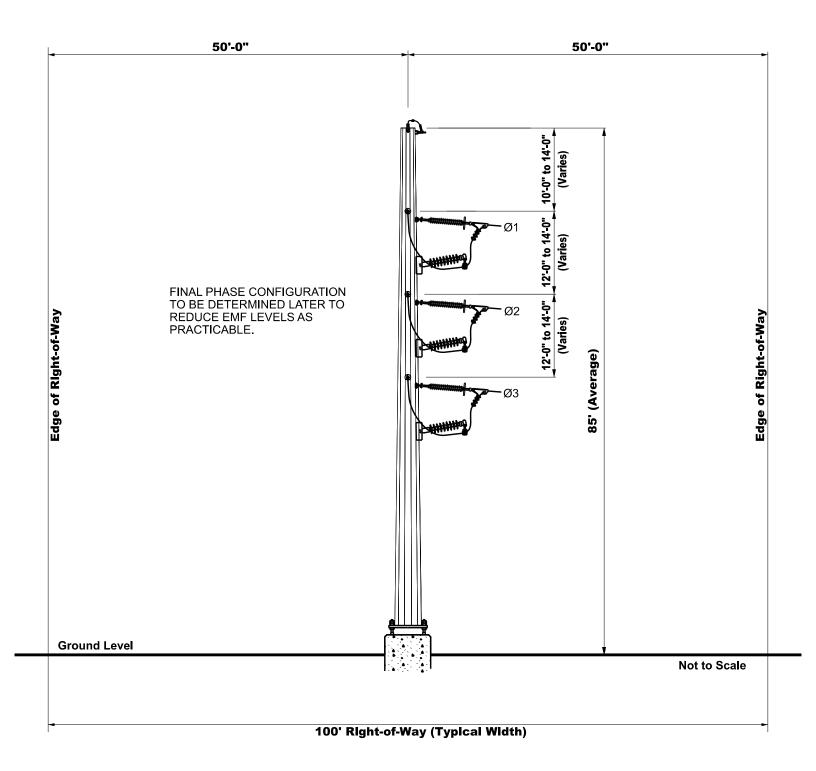


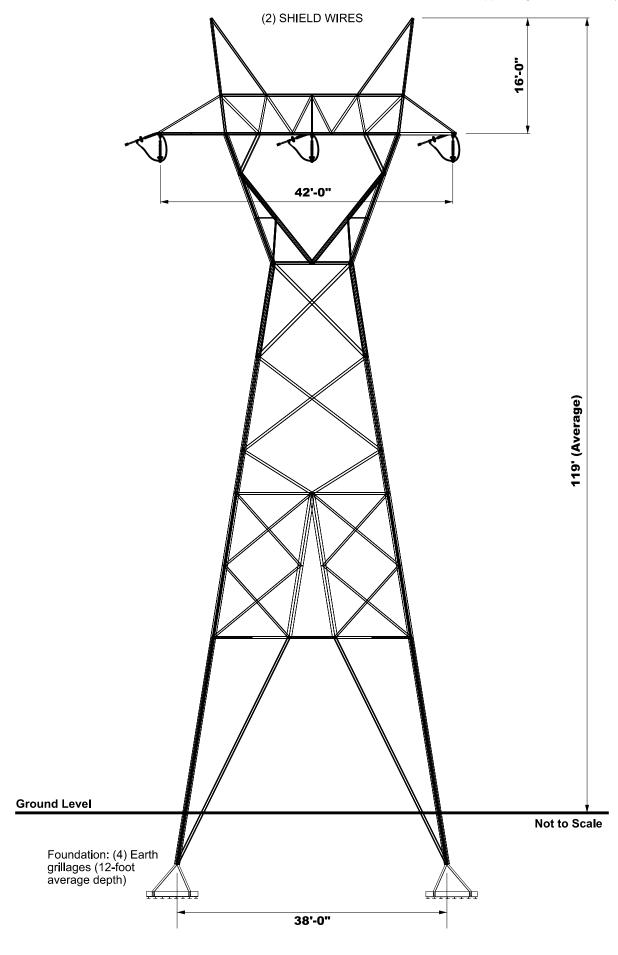












TYPICAL SCHEMATIC

